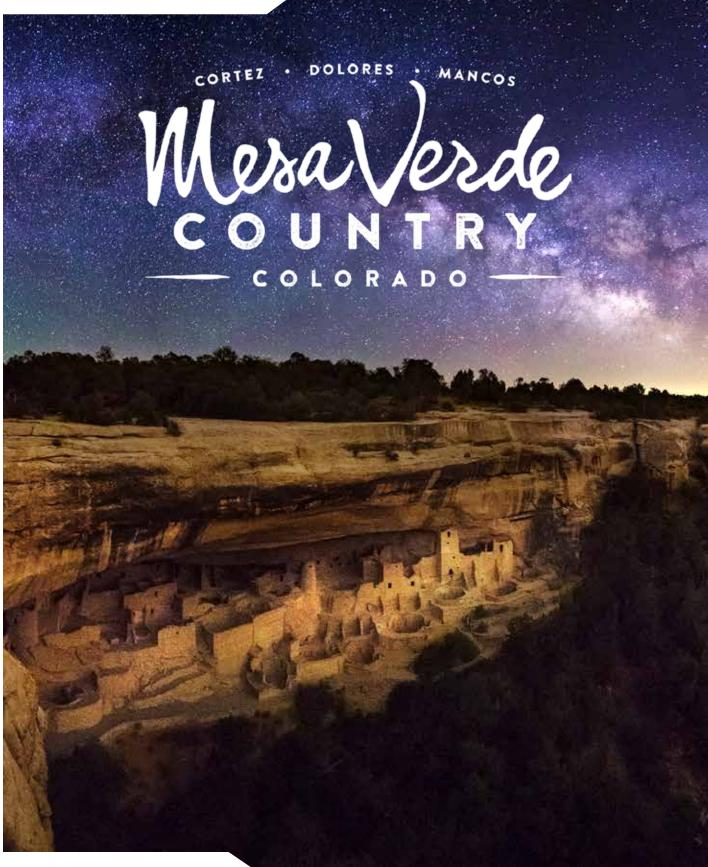
2022 TRAVEL GUIDE



PLAN YOUR TRIP OUTDOOR FUN CULTURE & HERITAGE

#EXPLOREMESAVERDE CORTEZ | DOLORES | MANCOS MESAVERDECOUNTRY.COM

Park Yourself Here

Experience all that Mesa Verde National Park has to offer.

MESA VERDE

-COLORADO-

•

In-Park Lodging • Campground • Guided and Private Tours Distinctive Dining • Handicrafts From 8 Native American Tribes

866.796.3534 | VisitMesaVerde.com



CONTENTS

FEATURES

ESSENTIALS	05
OUTDOOR FUN	06
EVENTS	12
MESA VERDE NATIONAL PARK	14
CULTURE & HERITAGE	18
ARTS & ARCHITECTURE	21
TRY ONE OF THESE NEXT	24
SCENIC BYWAYS	26
CORTEZ	28
DOLORES	29
MANCOS	30
LODGING	32
DINING	34





PHOTOGRAPHY CREDITS:

Emily Sierra, Wilkenson Visual, George H.H. Huey, Maren Christenson, Dolores Chamber, Susan Lisak, Mancos Chamber, Ute Mountain Tribal Park, Kim Campbell, Scott DW Smith, Steve Fassbinder, Matt Payne, SW Colorado Canyons Alliance, Diane McBride, Stephen Collector, @megbear, @troutturner, The Views RV Park, Barak Naggan, @Joke_Advanture, LeeAnn Ramsey, Rimrock Outfitters, Jodi Jahrling, Zu Gallery



The Mesa Verde Country 2022 Travel Planner is a Publication of Mesa Verde Country.

> Cover Photograph: Thomas Piekunka

The Mesa Verde Country 2022 Travel Planner is published annually by Mesa Verde Country. All information has been compiled carefully to ensure accuracy at time of publication. However, it is subject to change and Mesa Verde Country does not guarantee accuracy of all information furnished and is not responsible for errors or omissions.

©2022 Mesa Verde Country. All rights reserved.

P.O. Box HH • Cortez, CO 81321-0930

mesaverdecountry.com

For more information regarding Mesa Verde Country, email us: *info@mesaverdecountry.com*

Stay up to date on Colorado Travel & COVID-19 Protocol: colorado.com/colorado-travelcovid-19 or call 800-COLORADO

FREQUENTLY ASKED

HOW DO I PURCHASE MESA VERDE NP TOUR TICKETS?

Visit *recreation.gov* to purchase digital park entrance passes and ranger guided tour tickets. Tickets are available 14 days in advance, 8 a.m. MST, on a rolling daily window. For example, tickets for June 16th will be available starting June 2nd. All tour tickets will be sold online or by calling 877.444.6777.

Purchasing tickets in advance is strongly encouraged.

*Note: Once purchased, passes for Mesa Verde National Park must be printed or saved on your mobile device prior to use. Connectivity is limited or non-existent in the park, therefore printing the permit or saving it on your phone (so you can access it even if there is no wi-fi or cell service) is highly recommended.





WILL I SEE WILD ANIMALS?

Yes! Deer, elk, coyote, rabbits and even bear have been spotted. Farm animals such as cows, sheep, horses, chickens and goats are grazing in fields. Lizards are common sights in the desert areas. Less common are snakes, but they do live in the desert, so watch where you step.

ARE PETS ALLOWED?

There is a gated dog park in Cortez that offers lots of room to play and stretch. The dog water fountain is running most months. Pets are not allowed in the cliff dwellings at Mesa Verde National Park, but are allowed on most other area trails.

ARE THERE EV CHARGING STATIONS?

Yes! They are located at: Colorado Welcome Center, Main Street, *Cortez*; Boyle Park, on Grand Avenue, *Mancos*; 420 Central Ave, *Dolores*. There is also a Tesla Charging station in Mesa Verde National Park.

ESSENTIALS

MILES FROM

Phoenix	404
Denver	379
Grand Junction	227
Salt Lake City	358
Albuquerque	261

MILES TO

Mesa Verde National Park	8
Durango & Silverton Narrow Gauge Railroad	45

X **NEARBY AIRPORTS**

Cortez / Durango / Albuquerque / Salt Lake Denver / Phoenix

29 **ELEVATION**

Our elevation ranges from 6200 to 8250'. Altitude sickness can occur so stay hydrated. You'll adjust in a day or so.

<u>?</u> WIFI

Cell coverage is spotty, but free Wi-Fi is available at most hotels, restaurants and public buildings in Cortez, Dolores and Mancos. Mesa Verde National Park has service at Far View Lodge & Far View Terrace.

RELOCATION INFO

Montezuma County is a great place to live! High desert meets the Rocky Mountains in this 2,040 square mile-four-season-playground. Vast natural and cultural resources, lots of outdoor public land space, and three ski resorts are nearby. Three family-friendly communities total a population of 27,000 people, and average home prices range from \$210,000- 318,000. It's easy to see why we are growing, and would love to have you call Mesa Verde Country HOME!

WEATHER

Weather in Mesa Verde Country is usually mild, however snowstorms can occur as late as May and as early as October. June through September are warm to hot, with cool evenings.

> Average Sunny Days: 300+ **Annual Precipitation: 13"** Average Snowfall: 42"

SPRING

Everything's green! Services are beginning to open Temperatures range from 50-70°F.

SUMMER

Services are fully open and at its busiest. Find quieter areas of the Park by visiting the walking and hiking trails, Wetherill Mesa Loop, and National Monuments such as Hovenweep, Lowry, and Sand Canyon Pueblos. Drink plenty of water in warm months! Heat can be deadly for both pets and humans! Temperatures range from 85-95°F.

AUTUMN

Fall is absolutely magical and the weather is perfect for exploring. Some dwellings and services close in November, but the leaves changing color, warm days and cool nights make it a perfect season for outdoor and cultural exploration. Temperatures range from 40-76°F.

WINTER

A wonderful season for Nordic (cross country) skiing, snowshoeing and walking. Winter trails will be available once there is enough snow. Temperatures range from 28-38°F.

OUTDOOR FUN



TRUST LOOP - (part of Phil's World, Cortez) is a great trail for beginners and those who just want a fun ride. The 3.5 mile singletrack loop offers a fun ride the whole family can enjoy. *mtbproject.com/trail/4536821/trust-loop*

- ADD HIPPY LOOP a nice loop off Trust loop to extend mileage.
- BOGGY DRAW (Dolores) This is a great ride for those hot summer months. The old growth ponderosa forest of the San Juan National Forest keeps the trail mostly shaded and cooler than other local rides. E-bikes not allowed.
 - 8.4 miles, generally smooth, and mostly singletrack, which makes a family friendly day! *mtbproject.com/trail/4352303/boggy-draw-loop*

BLUE / INTERMEDIATE:

- CHICKEN CREEK (Mancos) Chicken Creek Road, #385 is a great beginner route, and you can head off on the "out-and-back" loop from here. It's a nice doubletrack option to extend further up CC as long as time or energy allows.
- > PHIL'S WORLD (Cortez): 26.8 miles of trails, 100% singletrack, e-bikes are not allowed. One of the Bureau of Land Managements "Backyard to Back Country" treasures, "Roller coaster singletrack through the high desert of SW Colorado." – Jeff Fox
- CANYONS OF THE ANCIENTS loop 7.5 mile intermediate-difficult blue trail singletrack
 - This is your trail if you like fun slightly techy singletrack, great scenery, and amazing cliff dwellings. The East Rock Creek Trail section is easy to moderate with a number of short, technical sections. Be on the watch for these sections. They are short and can easily be walked.

ENDURANCE BIKING

Talk about lucky! Road cyclists can enjoy our hundreds of miles of scenic high-altitude drives and byways!

DON'T MISS

The 12-Hours of Mesa Verde Endurance Bike Race! *12hoursofmesaverde.com*

TRAIL BIKING

600 miles of beginner, intermediate and challenging singletrack, climbs, sagebrush, slick rock and old growth forest trails make this the best kept secret in Colorado for biking.

WHAT YOU NEED TO KNOW:

- E-bikes are NOT allowed on many trails; check local regulations before you head out! For the most up-todate regulations, visit *swcocycling.com*
- Bicycle and e-assist rentals, equipment and repair are available.
- Higher elevations of the mesas and mountain trails offer incredible views, and cooler temperatures.
- Spring, summer, and fall are the best times to ride, but winter fat biking makes us a year-round biking adventure!

POPULAR RIDES	MILES	ROAD NAMES
MESA VERDE NATIONAL PARK	15-50	Park System Roads
DOLORES / MANCOS / CORTEZ	46.2	Highways 184, 160 & 145
HOUSE CREEK (ONE WAY)	11.7	County Road 30, Forest Service Roads 526 & 528
LEBANON ROAD & TOTTEN LAKE ROAD	26.2	County Road 25, Highway 184 & County Road 30
WEST FORK OF THE DOLORES RIVER (ONE WAY)	34.9+	Highway 145 & County Road 38

HIKING


Check for seasonal closures, rules and other information: *fs.fed.us/r2/sanjuan*

TRY THESE TRAILS:

- MCPHEE OVERLOOK TRAIL (Trail #155, San Juan National Forest)
- Starting elevation: 6,943 ft.
- Trail length: 8.9 miles one way
 Hiking level: easy to moderate Horses and mountain bikes are allowed on this trail
- WHY IT'S COOL: Trail follows the rim of McPhee Reservoir.
- Can you see the Ghost Town beneath the water?
- GEYSER SPRING TRAIL (#648, San Juan National Forest)
 - Starting Elevation: 8,600 ft.
 - Trail length: 1.3 miles one way
 - · Hiking level: moderate to difficult
 - WHY IT'S COOL: Trail ends at a small pool fed by the only true geyser in the state of Colorado. No swimming allowed.
- > THE BOX CANYON TRAIL (#617, San Juan National Forest)
 - 6.5 miles long. It begins at Forest Road 561 (West Mancos Road) and ends at Forest Trail 621 (West Mancos Trail). The trail is open for the following uses: hiking, horseback riding and motorcycle trail riding.








FISHING & BOATING

WATER, WILDLIFE, WOW!

Rent or bring your boats, kayaks, paddle boards and pontoons and enjoy breathtaking pristine places to add WOW to your stay!

- MCPHEE RESERVOIR The second largest body of water in Colorado, with over 50 miles of shoreline and vermilion cliffs backing up to the San Juan National Forest. A water sportsman paradise, with water skiing, jet skiing, fishing, exploring and feeling the cool lake breeze, McPhee should be a must do on your vacation list. Features a large boat ramp for motorized boating access, and two major entrances into the lake. Doc's Marina is open 7 days a week from May - Oct and offers boat slips and boat rentals, along with jet skis, paddleboards, pontoon boats and more.
- > DOLORES RIVER Major tributaries offer good fishing for rainbow, cutthroat and brown trout. Rafters, kayakers and tubers float down the Upper Dolores during the summer, which empties into the McPhee Reservoir. The Lower Dolores is rafting by permit only during times of large runoffs from McPhee Reservoir. Hop on the River Trail within the Town of Dolores! visitdolores.com
- JACKSON GULCH RESERVOIR Excellent camping, boat ramp. The calm waters of the Jackson Gulch Reservoir provide great family-friendly fishing. Stocked with rainbow trout. Canoes, kayaks and wakeless boating are allowed on this lake. Located in Mancos State Park. 970.533.7065 / cpw.state.co.us







HUNTING

Plan your hunt: Large and small game can all be found here! With the right preparation you can have a successful hunt! To plan your hunt, remember these important points:

- DO YOU HAVE HUNTER EDUCATION?
- WHICH SPECIES TO YOU WANT TO HUNT?
- WHERE DO YOU WANT TO HUNT?
- WHEN YOU DO WANT TO HUNT?
- WHAT DO YOU WANT TO HUNT WITH?
- TYPES OF LICENSES YOU CAN GET:
- DO YOU WANT TO HUNT WITH A GUIDE?
- DO YOU NEED LODGING OR CAMPING INFO?

All brochures can be found at: *cpw.state.co.us/bg/brochure* All the information to answer these questions and more can be found at: *coloradooutfitters.org* / *cpw.state.co.us*

> ALL TERRAIN VEHICLE (OHV/ATV)

There's no end to the experiences you can have! Check out some of the many trails designated for motorized use. Sideby-sides, motorcycles, and OHVs are welcomed on San Juan National Forest designated trails. For detailed maps go to Dolores Ranger District Office, 29211 Hwy 184, Dolores 970.882.7296 *fs.usda.gov/main/sanjuan*. Pick up a Motorized vehicle use map at the Dolores public lands office, or download the Avenza app (*avenzamaps.com*) for more information.

ASPEN LOOP TRAIL - (Trail #631, San Juan National Forest) - A multipurpose trail constructed by the San Juan National Forest and the Four Corners Trail Club. The trail is open to OHV's, motorized trail bikes, horseback riders, hikers, and mountain bikers. This 39-mile loop trail was designated as an OHV trail to accommodate motorized recreation enthusiasts. The parking lot is designed as a turnaround to accommodate trailer parking.

BOGGY DRAW OHV TRAIL -

(#194) - The Boggy Draw OHV trail is 30 miles long. It begins at Forest Road 527 Boggy Draw Rd. and ends at Boggy Draw OHV. The trail is open for the following uses: Off Highway Vehicles (OHV) less than or equal to 50 inches wide. Check with the Dolores Public Lands Office for additional trails and routes. Call 970.882.7296 for more information.



HORSEBACK RIDING

Four Corners Backcountry Horseman's Club educates, encourages and solicits active participation in the wise use of the back country resources. Visit *4cbch.org*

WEST MANCOS TRAIL - (#621, San Juan National Forest) - This trail is ten miles long. The West Mancos Trailhead is located adjacent to the Big Al Trail in the Transfer Recreation Area. Due to the steep nature of the upper portion of this trail, it can be very tricky in wet conditions and, if using this trail in early spring, be especially careful if you are on horseback. The West Mancos Trail continues upstream on the west side of the canyon before dropping to the West Mancos River level, then climbs steeply to Horsefly Flat, an open, grassy area. The trail ends at the Sharkstooth Trailhead, at the base of Hesperus Peak.

WILDLIFE

Mesa Verde Country is a high desert region, so you will see desert animals as well as mountain type animals. Be on the look out for the Collared and sagebrush lizards, Mule Deer, sage grouse, prairie dogs, elk, coyotes, mountain lions, bats, snakes, turkeys and even bear.

CAMPING

Colorado was made for camping! Be sure and check with our local resource offices for developed (fee based) and dispersed (free) details. Dolores Public Lands Office: 29211 Hwy 184, Dolores 970-882-7296 / *mesaverdecountry.com*; *fs.usda.gov/main/sanjuan*



wild west adventure in DURANGO, COLORADO



Colorado's Historic Durango & Silverton Narrow Gauge Railroad Experience world-famous canyon views on board our vintage trains. Join us on a scenic excursion or at one of our

Experience world-famous canyon views on board our vintage trains. Join us on a scenic excursion or at one of our special events for adults and kids. Durango, CO is in the heart of America's Southwest Grand Circle; it is the only point in the U.S. shared by four states. The circle has the largest concentration of national parks and monuments in the U.S.

Established 1881

RESERVE TODAY I DURANGOTRAIN.COM I 866.394.4197

Still mountains of fun!

For casino jackpots, sportsbook action, bingo, and endless excitement, look no further than Ute Mountain Casino!

From amazing food and accommodations to an easy-access travel center and RV park, Ute Mountain Casino is 30 years strong and **STILL THE ONE!**

f y D in TOWAOC, CO • 1-800-258-8007 UTEMOUNTAINCASINO.COM the best payouts Still the One the best rooms the best food





ARE YOU COLO-READY?





FRONT RANGE

FRONT RANGE The Rocky Mountain range most visible from Colorados most populous cities – Denve Colorado Springs, Fort Collins and Boulder – and from much of the Eastern Plains. Much of the urban region near these mountains is known as the Front Range as well.

WESTERN SLOPE

LEARN THE LINGO!

FURTEENER This is what we call those peaks that rise more than 14,000 feet above see level. We've got 58 of them, more than any other state in the continental U.S. Hardy hikers aim to "bag" – or summit – all of them. FOURTFENER

CONTINENTAL DIVIDE CONTINENTAL DIVIDE Also known as "the Divide," this ridge runs along the crests of the Rocky Mountains north to south. Rivers and streams west of the Divide flow to the Pacific Ocean, and east of the Divide to the Gulf of Mexico.

WEDIENTISEOU E This region refers to all of Colorado west of the Continental Divide. It's home to the Grand Mesa, the larges flattop mountain in the world (near Grand Junction). 5280 Derver is the Ville High City because it sits 5,280 feet (or one mile) above seal level. To be precise, the 13th step of the Colorado Stats Ceptol Building or the line of purple seats in Coors Field will put you exactly at 5280. (Pronounced: fifty-two eighty) CENTENNIAL STATE Colorado's official nickname refers to the year it earned statehood. That happened in 1876, the centennial anni-versary of the United States' declaration of independence.

FOUR CORNERS The point where Colorado, New Mexico, Arizona and Utah come together at one point in our extreme southwest corner, 40 miles from the Colorado city of Cortez. HIGH COUNTRY

THE TUNNEL

THE TUNNEL If you are headed to or from the High Country on I-70, you'll likely pass through the .1.7.mile Eisenhower/Johnson Memorial Tunnel. Since 1973, the tunnels have provided easy passage across the Continental Divide.

POWDER DAY

POWDER DAY Powder days follow snowy nights. That fresh snowfall means the conditions are set for sking and boarding that feels like you're floating down the slopes on air. Our deep, dry, fluffy powder is also good for cushioning the occasional fall.

MUD SCASUM This glorious harbinger of spring is typically slotted or the calendar for late April of May. It occurs when winter's snow starts to melt and rive swell, making for amazing fishing, thrilling whitewater rafting and great High Cour lodging deals. A fancy way to say "the mountains," uttered mostly by local weathercasters.

MUD SEASON

DENVER SHORTHAND

LODO Short for Lower Downtown, Denver's lively, walkable, historic downtown.

LOHI Short for Lower Highlands, a neighborhood full of exceptional food and drink with outstanding views of downtown Denver.

RINO Short for River North, a hip cultural and food scene emerging in Denver's former warehouse district.

С

MESAVERDECOUNTRY.COM 11

EVENT CALENDAR

MAY 7

12 Hours of Mesa Verde Endurance Bike Race Montezuma County Fairgrounds/Phil's World Trail System / 970.749.1060 12hoursofmesaverde.com

JUNE 9 - 11

Ute Mountain Round-Up Rodeo Montezuma County Fairgrounds, Cortez 970.565.1000 / utemountainroundup.org

JUNE 18

Burrofest mancoscreativedistrict.com/events

JUNE 25 Celtic Fair cortezcelticfair.com

JULY 4

Cortez Fireworks Display Centennial Park, Cortez / 970.565.3414

JULY 9 Ride of the Ancients Gravel Grinder rideoftheancients.com

JULY 29-31 Mancos Days Boyle Park, Mancos / 970.533.7434 facebook.com/mancoscoloradodays

JULY 29 - AUGUST 6

Montezuma County Fair Montezuma County Fairgrounds, Cortez 970.565.3123 *montezumacountyfair.com*

AUGUST 5 - 7

Cortez Rendezvous Hot Air Balloon Rally Parque de Vida, Cortez fundandgames620@gmail.com

AUGUST 6 Boggy Draw Beat Down Boggy Draw Trail System doloresrace.com

AUGUST 20

Mancos Valley Summer Brewfest Cottonwood Park, Mancos / 970.533.9761 mancosbrewingcompany.com

SEPTEMBER 24 Mancos Valley River Film Festival Mancos Opera House, Mancos

NOVEMBER 27 Artist Sunday mancoscreativedistrict.com/events

DECEMBER 2 Olde Fashioned Christmas mancoscreativedistrict.com/events

DECEMBER 3 Four Corners Realtors Parade of Lights Downtown Main Street, Cortez 970.565.8408









ONGOING EVENTS

CORTEZ FARMERS MARKET

June – September (Saturday's 7:30 AM - 11:30 AM) October (Saturday's 8:30 AM - 11:30 AM) 109 West Main Street, Cortez 970.565.3123 / cortezfarmmarket.com

DOLORES FARMERS MARKET

June – October (Wednesday's 4:00 PM - 7:00 PM) Flander's Park, Downtown Dolores 970.882.7720 / *townofdolores.com*

MANCOS FARMERS MARKET

June – October (Thursday's 4:00 PM - 7:00 PM) Grand Avenue, Downtown Mancos 970.533.7434 / *mancosvalley.com*

GRAND SUMMER NIGHTS

2nd Saturday May - October Mancos

THIRD THURSDAYS

June-September Montezuma Park, Cortez *shopcortez.com*

NATIVE AMERICAN DANCES

June – August (Thursday's 4:00 PM - 7:00 PM) Cortez Cultural Center, 25 N. Market Street, Cortez / 970.565.1151 *cortezculturalcenter.org*

*Event calendar is subject to change without notice. Please call ahead or check website(s) for event details. For more information on events not listed go to lovelocalmontezuma.com

BEST ADVICE

MESA VERDE COUNTRY VISITOR INFORMATION

Colorado Welcome Center 928 E. Main, Cortez mesaverdecountry.com

COLORADO WELCOME CENTER

928 E. Main, Cortez Maps, brochures, friendly travel counselors help you enjoy your stay!

HIGH DESERT LIFE OUTDOORS & EXCHANGE

Everything to get you outside! Camping gear, Souvenirs, apparel, backpacks, rafting and much more. We are also a full Outdoor consignment shop. Facebook and Instagram or *highdesertoutdoors.life*

DOLORES PUBLIC LANDS OFFICE

Call 970.882.7296 or drop by their office at 29211 Hwy 184, Dolores. *fs.usda.gov/recmain/sanjuan/recreation*

CYCLING ASSOCIATION (SWCCA)

These folks make the rules and maintain many of the mountain biking trails in Mesa Verde Country. *swcca@swcocycling.com* and *mtbproject.com/club/4331587/kokopelli-bike-club*

DOLORES OUTFITTERS

Outdoor sports rentals - Jeeps, side-by-sides, kayaks, tubes, stand-up paddleboards, fly-fishing equipment, boats,cross country equipment and snowmobiles. 970.676.0066 / *doloresoutfitters.com* / f doloresoutfitters

KOKOPELLI BIKE & BOARD

Cross country, downhill skis, fat tire and mountain bikes, equipment rentals, and so much more. 970.565.4408 (Cortez) / 970.676.0060 (Dolores) *kokopellibike.com*







430 N. State Street • Cortez | 970-565-8577 www.daysinncortez.com

BY

WYNDHAM

Continental Breakfast Wi-Fi Heated Outdoor Pool and Hot Tub (seasonal) Pet-Friendly rooms are available

MESA VERDE NATIONAL PARK



Mesa Verde National Park was established in 1906 to preserve and interpret the archaeological heritage of the Ancestral Pueblo people who made it their home. For over 700 years, the Ancestral Pueblo people built thriving communities on the mesas and in the cliffs of Mesa Verde. Today, the park protects the rich cultural heritage of 26 tribes and offers visitors a spectacular window into the past. This World Heritage Site and International Dark Sky Park is home to over a thousand species, including several that live nowhere else on earth.

While still farming the mesa tops, many began living in pueblos they built beneath the overhanging cliffs. The structures ranged in size from one-room storage areas to villages of more than 150 rooms. They continued to reside in the alcoves, repairing, remodeling, and constructing new rooms for nearly a century. By the late 1270s, the population began migrating south into present-day New Mexico and Arizona. Mesa Verde National Park preserves a spectacular reminder of this ancient culture.

For complete information, visit *nps.gov/meve* or stop by the Colorado Welcome Center, 928 E. Main Street in Cortez.



The park is open all year long. There is so much to see, even when the ranger assisted tours are closed. Visit by car or on a self guided tour; don't miss the beauty that is a sacred place!

- Get oriented at the Visitor Center at the entrance. Guided tours of some of the dwellings must be purchased in advance. Visit *recreation.gov* to purchase your tickets up to two weeks in advance. Check for current safety conditions and protocols before visiting.
- Interpretive tours can also be purchased at *visitmesaverde.com*
- Pets are allowed inside the Park, but are restricted in many areas. Be sure and check before you enter the Park for rules on bringing Fido. *nps.gov/meve*
- Allow 45-60 minutes to drive to the sites from the Visitor and Research area.
- As you travel into the Park, you will notice a change in elevation. Altitude sickness can occur, take it slow, and drink plenty of water.
- Hiking and climbing ladders in and out is a part of most cliff dwelling tours. Visit the mesa top sites for a less rigorous experience.
- Elevations in the Park range from 6,900 8,572 feet.
- Enjoy hiking, or traveling with your bicycle. Long House Loop is open seasonally, during the day for hiking and bicycle riding.
- Watch for wildlife turkey, deer and bear are very common.
- Wander Prater Ridge Trail, and try to decipher the art on the Petroglyph Trail, or discover the lushness of Spruce Canyon.

EXPLORE THE PARK BY CAR »

MESA TOP LOOP ROAD

A six-mile drive offering amazing canyon views. Learn about the Ancestral Puebloan people's occupation and architecture through time. There are 12 easily-accessible sites, including surface dwellings and cliff dwelling views. Highlights include Square Tower House, Sun Point Overlook, and views of Cliff Palace from Sun Point and Sun Temple

stops. Overlooks also found on the six-mile (10 km) Cliff Palace Loop Road.

CEDAR TREE TOWER

Mesa Top Tower and Kiva and Ancestral Puebloan village can be viewed from the road.

FAR VIEW SITES COMPLEX

FIVE MESA TOP VILLAGES & FAR VIEW RESERVOIR

Hike to see Far View House plus four other villages and a dry reservoir on a level 3/4-mile (1.2 km) unpaved trail.

EXPLORE ON YOUR OWN »

BADGER HOUSE TRAIL

TRAIL TO FOUR MESA TOP SITES


Journey through 600 years of prehistory. The 2.25 mile (3.6 km) round-trip trail through Badger House Community early mesa-top sites begins at Wetherill Mesa Kiosk.


STEP HOUSE

PITHOUSE, PETROGLYPHS & CLIFF DWELLING

This is one of the only alcove sites that contains evidence of both Basketmaker and Pueblo occupation. Total walking distance is about one mile (1.6 km) round-trip. Trail begins near the Wetherill Mesa Kiosk.







RANGER ASSISTED TOURS »

A ranger-assisted tour is a timed-entry experience that allows visitors to move through a cliff dwelling at their own pace and in a socially distanced way. Rangers stationed along the route will facilitate and provide interpretation. Visit *recreation.gov* to purchase tour tickets, or visit *visitmesaverde.com* for expanded interpretative tours.

The one cliff dwelling that can be visited without a tour is Step House, on Wetherill Mesa. However, there are many self guided villages and dwellings that can be seen year-round.

Cliff Palace, Balcony House, and Long House are all open for the 2022 season. Visit *nps.gov/meve* for current dates and times.

- Tours can be strenuous. Due to high demand during the busy summer season, you may be asked to choose only one tour per day.
- Tour tickets for Cliff Palace and Long House must be purchased in person but can be purchased up to two weeks in advance online.



CLIFF PALACE

MESA VERDE'S LARGEST CLIFF DWELLING

Please visit *nps.gov/meve* for current, detailed information on this tour. Please visit *recreation.gov* to purchase tour tickets. This one-hour, Ranger-guided tour involves climbing four 8-10ft. (2.6-3m) ladders on a 100ft (30m) vertical climb. Total walking distance is about 1/4-mile (.4km), round-trip. The tour begins at Cliff Palace Overlook, a 23-mile (37km), one-hour drive from the Visitor and Research Center.

BALCONY HOUSE

The most adventurous tour in the park and not for the faint-ofheart. You will scale the face of a cliff via several tall ladders, squeeze your way through a narrow tunnel on your hands and knees, and explore some of the same passages used over 800 years ago!

For those ready for the challenge, this tour offers you the chance to follow in the footsteps of the Ancestral Pueblo residents who lived there. For a virtual tour, visit *go.nps.gov/BHvideo*

LONG HOUSE

MESA VERDE'S MOST IN-DEPTH TOUR

Please visit *nps.gov/meve* for current, detailed information on this tour for 2022. Please visit *recreation.gov* to purchase tour tickets. Start at Wetherill Mesa information kiosk for a two-hour Ranger-guided tour. This tour involves hiking at least 2.25 miles (3.6km) round-trip, and climbing two 15-foot (4.5m) ladders within the site. The tour ends at the Long House trailhead, giving you a choice of returning to the kiosk or exploring more of Wetherill Mesa on your own. Allow about 2.5 hours (total) for tour and return to the kiosk.





FOUR CORNERS REGIONAL MAP





mesaverdecountry.com 17

CULTURE & HERITAGE



CANYONS OF THE ANCIENTS NATIONAL MONUMENT

At a whopping 176,000 acres, CANM has the highest known density of archaeological sites in the United States. More than 6,000 ancient sites have been identified, including villages, cliff dwellings, underground ceremonial chambers, and rock art. The Monument has been used or inhabited by humans for thousands of years, and continues to be used by humans today. CANM was declared a National Monument in 2000.

- Stop at the CANM Visitor Center and Museum for orientation, maps, and current conditions, visit blm.gov/learn/interpretive-centers/CANM-visitor-center-museum, or call 970.882.5600.
- Did you know? Canyons of the Ancients is part of the Trail of the Ancients National Scenic Byway!

THINGS TO KNOW:

- Dog-friendly with a leash. Please pick up after your pet.
- BRING WATER with you in warm weather.
- Some sites in this "outdoor museum" are not apparent to the untrained eye, and precise locations are not publicized.
- Do not dig in the sites! Do not pick up artifacts! It is illegal to remove artifacts.
- Cell and WIFI service are intermittent.
- Many roads are primitive and unpaved.
- Primitive camping is allowed in most areas.

VISITORS CENTER

This museum is also headquarters for Canyons of the Ancients National Monument, and is considered Southwest Colorado's premier display of the culture and history of the Ancestral Puebloan people, and other Native tribes. The museum also displays methods that modern archaeologists use to reveal the past, and preserves artifacts and records from excavations in the Four Corners area. They also feature special rotating exhibits and events annually.

This museum is family-friendly and wheelchair-accessible. and also offers audio-captioned visuals, public restrooms and bus parking. Golden Pass and/ or America the Beautiful Pass holders get in free. Don't miss the amazing views, picnic areas and two excavated sites on location, which are also wheelchair-accessible.





HOVENWEEP NATIONAL MONUMENT

Hovenweep is the largest site within CANM, and was once home to over 2,500 people. This village was built between A.D. 1200 and 1300, and building similarities in architecture, masonry and pottery styles indicate Hovenweep inhabitants were closely associated with other groups living at Mesa Verde. Explore a variety of structures, including multistory towers, and learn about the people who planted and farmed this area long ago.

THINGS TO KNOW ABOUT HNM:

- Admission is free.
- Do not use GPS to find your way to Hovenweep.
 Follow the directions from their webpage below.
- Hovenweep trails are open year-round, sunrise to sunset, depending on weather conditions.
- 31 tent campsites open year-round. Picnic tables and flush toilets available.
- Square Tower is the most accessible of the five sites within Hovenweep.
- Bring your hiking shoes for some really wonderful trails to hike. Be aware that cell service can be intermittent.
- Pets on a leash are allowed on trails. Please pick up after your pet.
- Summer gets HOT!! Pets can die from heat exhaustion. Do not leave your pets inside of your vehicle in the summer.
- Call 970.562.4282 or visit *nps.gov/hove*

DON'T MISS »

LOWRY PUEBLO

The only developed recreation site within the Monument. It has standing walls that have been stabilized, 40 rooms, eight kivas and a Great Kiva - underground ceremonial chamber. The picnic area, restroom, and trail are all wheelchair-accessible. There is no water or phone service.

SAND CANYON TRAIL

This 6.5-mile trail is used for hiking and mountain biking. It is one of the largest prehistoric settlements in this region, and has 420 rooms, 100 kivas, and 14 towers, but no exposed walls. Sand Canyon Pueblo is adjacent to the upper (north) trailhead for Sand Canyon. There is a small parking area, but no water, restroom, phone or wheelchair-access.

UTE MOUNTAIN TRIBAL PARK

The 13 Ute Bands are the oldest residents of Colorado, and historically roamed throughout Colorado, Utah, and New Mexico as hunter-gatherer societies. The separate bands moved with the seasons for the best hunting and harvest. The present-day Weenuche Band live in the communities of Towaoc and White Mesa to the west in Utah. This thriving Band celebrates the Bear Dance and Sun Dance every year, which connect old ways with the new in rich, colorful pageantry of song and dance. The Bear Dance celebration is open to the public. An in-depth experience not to be missed. Knowledgeable Ute Tribal Guides will lead you on an incredible adventure, while they interpret tribal culture, pictographs, cliff dwellings, surface ruins and artifacts. Half-day (easy) tours will visit Ancestral Pueblo petroglyphs, scenic lands, pictographs panels, geological land formations, and surface sites. Fullday (active) tours involve a three-mile walk on unpaved trails and a climb of five ladders to visit four well preserved canyon cliff dwellings in Lion Canyon. A round trip drive on gravel and dirt roads of roughly 80 miles on the full day, and 40 miles for the half-day tours.

- Visit mesaverdecountry.com/ute-mountain-tribal-park
 970.565.9653 / email: utepark@fone.net
- Visit the Colorado Welcome Center in Cortez for brochures and tour information.
- Tribal Park Visitor Center: Corner of Highway Junction 160/491
- Main Tribal Park Office: 480 Sunset Blvd. in Towaoc.
- Operating Hours: 8:00 am to 4:30 pm, seasonally.

NOTAH DINEH TRADING CO. & MUSEUM

This trading company was established in 1961 and features the largest collection of Navajo rugs, jewelry and Native American arts & crafts in the Four Corners. Trading posts are a time-honored tradition of working with American Indian artists, and still exist throughout the Southwest. The free museum displays a wonderful collection of antique weavings and other treasures.


800.444.2024 / notahdineh.com/museum.html


THE FOUR CORNERS MONUMENT

This is the only place in the United States where four states meet: Arizona, New Mexico, Utah and Colorado. The nearest town for services and accommodations is Cortez, Colorado roughly 38 miles away.

The original marker erected in 1912 was a simple cement pad, but has since been redone in granite and brass. Navajo vendors sell handmade jewelry, crafts and traditional Navajo foods nearby. Picnic tables and self-contained restrooms are available. This area is very remote, and offers no running water, electricity, or telephones. There is limited cell service.







Navajo Rugs - Native American Jewelry and Pottery - Old Pawn Jewelry - Museum Visit our trading post and museum in Cortez, open 6 days a week. Notah-Dineh features the finest in Native American arts and crafts in the Four Corners.

345 W. Main St. | Cortez, CO 81321 | 1.800.444.2024 | 970.565.9607 | www.notahdineh.com

ARTS & ARCHITECTURE

The ancient artists who left behind expert woven rugs, painted pottery and interpretive rock art have inspired a modern community of artists, makers and creators who call Mesa Verde Country their blank canvas to create within. Check out these options in Cortez and Mancos, to purchase a must-have creation, or make something of your very own!



ARTISANS OF MANCOS

101 Grand Ave, Mancos / 970.533.7040 artisansofmancos.com

An artist co-op chock full of creative works, wearable art, and much, much more.

CORTEZ CULTURAL CENTER

25 N. Market St, Cortez / 970.565-1151 cortezculturalcenter.org

Check their website for current hours of operation. Gift shop, local art for sale, and local Native American artisans are featured in this historic building.

COWBOY FORGE

43290 Rd J.9 Loop, Mancos / 970.903.4036 *cowboyforge.com*

A traditional blacksmith shop offering classes for all skill levels.

KILGORE AMERICAN INDIAN ART

100 Grand Ave, Mancos / 970.533-9138 *kilgoreamericanindianart.net*

A world-class collection of rare and antique American Indian art and Native American history.

PAINTED TURTLE STUDIO AND

GALLERY

200 W. Grand Ave, Mancos / 970.533.7136 paintedturtlestudio.org

A wonderful space for community and creativity offering classes, a full clay studio, and a paint-your-own-ceramics drop in.

RAVEN HOUSE GALLERY

120 Grand Ave, Mancos / 970.533.7149

ravenhousegallery.com

Raven House is a managed gallery, each of the showing artists taking some time each week to staff the store. It is home to more than a dozen local artists.

SCHOOL OF THE WEST

Work and learn directly in an artist's studio, or outdoors in the beautiful Mancos Valley. *schoolofthewest.org*

TURQUOISE RAVEN ART GALLERY

104 E. Main St, Cortez / 970.529.3597 facebook.com/TurquoiseRavenArtGallery

Workshops, music, poetry, art and more. This gallery is bright and airy, giving it a museum feel. Well placed furniture gives visitors time to relax and enjoy the artwork and the vibe of this creative gallery.

ZU GALLERY

48 W. Main St, Cortez / 970.235.1107 zugallery.com

Zu Gallery features local artists and craftsmen, and offers creative gifts, fun weekly events, plus workshops & classes for all ages and skill levels.


FIND MORE ART IN MANCOS


In Mancos, The **Creative Art District** beckons you to stroll up and down the streets, shopping to your hearts content. You can also get a taste of local history by visiting the **Mancos Common Press**, a 1900's newspaper shop historically restored as an educational print studio. And don't forget Mancos' newest **Boys and Burls Wood Turning Studio** tucked in the middle of town. Don't miss the annual Burro Fest, Artists Sunday Sale, and more! *mancoscreativedistrict.com*





HERE ARE SEASONAL WAYS TO





Services are fully open and at their busiest. Temperatures range from 85-96°F. Expect afternoon showers in August.

HIKING

McPhee Trail Overlook - Dolores Badger House Trail - MVNP

BIKING

Mavericks/Italian Loop - Dolores

WATER FUN: McPhee Reservoir - Dolores

HORSEBACK RIDING: Mancos & Cortez

MOUNTAIN CRAFTED & GROWN

Mancos Brewery - Mancos Yellow Car Country Wine - Cortez

HERITAGE & HISTORY

700 Years Tour & Wetherill Mesa Loop - MVNP Sand Canyon Cultural Tours

SCENIC DRIVES

Trail of the Ancients Scenic Byway

EVENTS

Ute Mountain Round Up Rodeo BurroFest - Mancos Boggy Draw Beatdown - Dolores Third Thursdays music event - Cortez Ride of the Ancients Gravel Grinder Event - Dolores Fall is our favorite, the weather is perfect for exploring! Leaves changing color, warm days and cool nights. Temperatures range from 40-76°F.

HIKING

Geyser Spring Trail, Box Canyon Trail - Dolores

BIKING

Stinking Springs/Phil's World - Cortez McPhee Trail - Dolores

WATER FUN

Fly Fishing - Dolores

MOUNTAIN CRAFTED & GROWN

Sutcliffe Winery - Cortez EsoTerra Cider - Dolores

HERITAGE & HISTORY

Far View Explorer Tour - Cortez Lowry & Sand Canyon Pueblos - Cortez

NATIONAL & STATE PARKS

Mesa Verde National Park


SCENIC DRIVES

San Juan Skyway Scenic Byway

EVENTS

Mancos Valley River Film Festival - Mancos Mancos Valley Summer BrewFest - Mancos Dolores Harvest Fest - Dolores

MAKE THE MOST OF YOUR STAY!





This is a wonderful season for Nordic skiing, snowshoeing – bundle up and go outdoors! Temperatures range from 28-38°F.

HIKING

Hawkins Preserve & Carpenter Trail - Cortez

BIKING

Phil's World & George Geer - Cortez

CROSS COUNTRY SKIING

& SNOWSHOEING

Prater Ridge - MVNP Point Lookout - MVNP Conquistador - Cortez Chicken Creek - Mancos

MOUNTAIN CRAFTED & GROWN

WildEdge Brewing Collective - Cortez Dolores River Brewery - Dolores

HERITAGE & HISTORY

Hovenweep National Monument CANM Museum & Visitor's Center - Dolores Lowry Pueblo - Cortez

NATIONAL & STATE PARKS

Mancos State Park

SCENIC DRIVES

Trail of the Ancients Scenic Byway Ancient Voices Audio Driving Tour Everything's green! Services at MVNP are beginning to open. Temperatures range from 50-70°F.

HIKING

Sand Canyon Trails - Cortez

BIKING

Lemon Head/Phil's World - Cortez Coco Race Abajo/Phil's World - Cortez

HORSEBACK RIDING

West Mancos Trail - Mancos

MOUNTAIN CRAFTED & GROWN

Fenceline Cidery - Mancos

HERITAGE & HISTORY

Cortez Cultural Center - Cortez Brewery Tours - Cortez, Dolores & Mancos Canyons of the Ancients National Monument (CANM) CANM Visitor Center & Museum - Dolores

NATIONAL & STATE PARKS

Mesa Verde National Park

SCENIC DRIVES

Trail of the Ancients Scenic Byway

EVENTS

12 Hours of Mesa Verde Endurance Bike Race - Cortez Four States Ag Expo - Cortez

TRY ONE OF THESE NEXT!








Stay overnight in a hotel room, or adventure out with a stay in a yurt, a log cabin, or your own RV.

2 Stand in four states at once. The Four Corners National Monument is the only place in the U.S. where four states intersect at one point. On your return, try your luck at the Ute Mountain Casino.

3 Visit Lowry Pueblo, the only developed site within Canyons of the Ancients National Monument. You'll see an amazing village with 40 rooms and a gathering room called a kiva.

4 Take an interpretive tour with SCCA, a stewardship organization within CANM. *swcocanyons.org*

5 Mancos is steeped in the cowboy way of life. Catch a cattle drive, go horseback riding, and enjoy a chuckwagon supper.








6 Go standup paddleboarding at McPhee Reservoir, or try kayaking, fishing, boating, or hiking, which are also great options for a day on the lake with incredible views.


7 Visit historic Dolores, home of the Rio Grande Southern Museum, depot and Galloping Goose No. 5, which played a major role in Colorado's rich mining history.

B Gorgeous sandstone cliffs reward hikers at Canyons of the Ancients National Monument. Get your history legs under you by visiting the CANM Visitor center and museum First! Learn about the history of the Ancestral People who lived here through artifacts, rotating exhibits and a fascinating timeline that expresses the cultural experience between past and present.

9 Visit Hovenweep National Monument. Marvel at the towers and differently shaped dwellings. Friendly Visitor Center staff are happy to share information on these mysterious structures and their purpose.

10 Shopaholics rejoice! Artistans, galleries and trading posts showcase arts and culture unique to Mesa Verde Country.



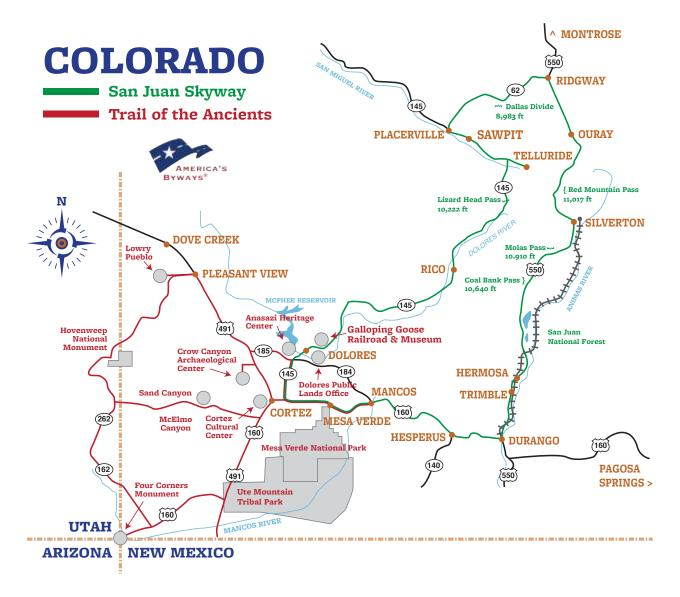






SCENIC BYWAYS





SAN JUAN SKYWAY »

The San Juan Skyway, a 232 mile road loop, known as Colorado's most scenic drive, spanning elevations from 6,200 to 11,008 feet. You will experience majestic 14ers, deep valleys, roaring rivers, and breathtaking views.

> Start in Cortez, Dolores or Mancos, and head north into the San Juan National forest. You'll see fresh, subalpine forests, historic mining towns, expansive cattle ranges and present-day resort communities. Visit *sjma.org* or *mesaverdecountry.com*.

TRAIL OF THE ANCIENTS »

This 114-mile historic portion of a larger byway highlights the long and intriguing story of the Native American peoples who made this valley their home. This area is truly the archaeological heartland of America, and takes you on a journey from the past to the future, and from adventure to understanding. Visit *mesaverdecountry.com* for more information.

SO MUCH MORE TO EXPLORE

HISTORY & ARCHAEOLOGY					APPROX	. DISTANC	MILES)					
ATTRACTION	ARCHAEOLOGY	CULTURE	CAMPING	HIKING	NATURE	TOURS	MUSEUM	BIKING	CORTEZ	MANCOS	DOLORES	VISITATION
CORTEZ CULTURAL CENTER 25 N. Market Street, Cortez / 970.565.1151 cortezculturalcenter.org	•	•					•		0	15	10	1-2 HOURS
CANM VISITOR CENTER 27501 Hwy. 184, Dolores / 970.882.5600 blm.gov/learn/interpretive-centers/CANM-visitor-center- museum	•	•		•	•		•		10	20	3	□-1 DAY
MESA VERDE NATIONAL PARK 970.529.4465 nps.gov/meve	•	•	•	•	•	•	•	SOME	10	7	20	1-2 DAY
CANYONS OF THE ANCIENTS HEADQUARTERS 27501 Hwy. 184, Dolores / 970.882.5600 blm.gov/learn/interpretive-centers/CANM-visitor-center- museum	•	•		•	•		•	•	10	20	3	1-3 DAYS
UTE MOUNTAIN TRIBAL PARK Towaoc, Colorado / 970.565.9653 utemountaintribalpark.info	•	•	•	•	•	•	•	SOME	18	36	29	□-1 DAY
LOWRY PUEBLO Pleasant View, Colorado / 970.882.5600 blm.gov/visit/lowry-pueblo-national-historic-landmark	•	•		•	•				28	42	20	D DAY
HOVENWEEP NATIONAL MONUMENT 970.562.4282 nps.gov/hove	•	•	•	•	•		•		43	51	53	1 DAY
NEARBY A	Y ATTRACTIONS APPROX. DISTANC							APPROX. DISTANCE FROM (MILES)		TIME		
TRAIL OF THE ANCIENTS 970.565.8227 trailoftheancients.com	•	•	•	•	•	•	•		0	10	10	3-4 DAYS
SAN JUAN SKYWAY 970.247.4874 colorado.com/sanjuanskyway	•	•	•	•	•			•	CONNECTS CORTEZ, MANCOS AND DOLORES		1 DAY	
FOUR CORNERS MONUMENT 928.206.2540 navajonationparks.org		•							38	52	49	1 HOUR
DURANGO & SILVERTON NARROW GAUGE RAILROAD 888.872.4607 durangotrain.com					•	•	•		45	27	49	5-10 HOURS
ARCHES NATIONAL PARK 435.719.2100 nps.gov/arch	•	•	•	•	•	•	•	SOME	114	132	110	2-4 HOURS
MONUMENT VALLEY 435.727.5870 navajonationparks.org	•	•	•	•	•	•	•		118	136	129	D DAY

CORTEZ



Cortez is just eight miles from Mesa Verde National Park, and considered the cultural center of Mesa Verde Country. Strong Agricultural traditions and Native American heritage offer a glimpse into the valley that is shadowed by Mesa Verde. Ancient cliff dwellings, cowboys, and farms mingle with art galleries, shopping and lodging accommodations.

Cortez has long been a trade route for Native and Spanish settlers, and is still considered the trade center for the Four Corners region. Its culture is steeped in the ancient history of the indigenous people who still call this high desert valley home. See intricate artwork, artifacts and customs of the native people at the Cortez Cultural Center. And make Cortez your base camp for the 114-mile Trail of the Ancients Scenic Byway, that tours through natural wonders and archaeological points of interest.

Locally sourced cuisine, Colorado wines, ciders and craft breweries mark the agricultural traditions that date back to the Ancestral Puebloans' cultivation here. Heirloom and heritage corn, beans and squash have been raised in Cortez for centuries. What you see growing in the lush fields translates to the bounty in our local restaurants and weekly farmer's markets.


With more than 600 acres of parks, trails, and open space there's plenty of room to play. To the north, you'll find Carpenter Natural Area with 176 acres and easy access to trails. To the south, visit the 122-acre Hawkins Preserve, where you can hike, bike, rock climb and star-gaze from the slick rock trails to the canyon edge overlooking McElmo Creek. Don't miss the excavated archaeological sites in the preserve. After a day making memories, settle in for the night at a cozy Cortez lodge, so you're well-rested when you begin the next day's adventures. Stop by the Colorado Welcome Center, 928 E. Main St. for local information on tours, lodging and things to see while visiting. Relocating? We can help with your newcomer questions!

ACTIVITIES INCLUDE:

- Native American Dances at the Cortez Cultural Center.
- Third Thursdays in Montezuma Park.
- Visit a Trading Post like Notah Dineh for souvenirs.
- · Sample a brewery, winery or cidery.
- Antiquing in the largest store in the Four Corners!
- Swim, climb, and play ball year-round at the Cortez Recreation Center.
- Play a round of golf at the Conquistador golf course.
- · Bouldering in Hawkins Preserve (with a permit, of course!)
- Tennis, Pickleball and Disc Golf! Don't miss in over 600 acres of Cortez Parks and Open Spaces.



DOLORES



ADVENTURE SEEKERS - look no further. This is your base camp for the whole family! With the Dolores River running south into McPhee Reservoir, and beautiful sandstone cliffs surrounding, this charming town offers the perfect location for your next outdoor experience!

Centered between the San Juan National Forest and the Reservoir, Dolores offers plenty of options for stays at motels, cabins and RV Parks, several right on the river. Canyon of the Ancients Museum features two Native American ruins and lots of cultural heritage to wander through.

Mountain bikers and hikers love the uncrowded trails of Boggy Draw, Sage Hen and the River Trail, and fishermen find some of the best fly fishing waters in Southwest Colorado just below the reservoir! Boaters and paddle boarders love McPhee Reservoir, one of the largest and pristine lakes in Colorado, with 50 miles of shoreline and a marina for all your boating and fishing needs.

Trails for horseback riding, dirt biking, hiking and side-by-sides can be found here. Motorcyclists love Dolores for its smooth roads and gorgeous views as they make their way up Highway 145 along the Dolores River. The friendly town welcomes clubs and groups and hosts many public events throughout the season. Winter blesses Dolores with landscape perfect for snowshoeing, snowmobiling and cross country skiing.

Railroad buffs rejoice! In 1891, Dolores became a major stop on the rail line between Ridgway, Telluride and Durango. Check out the Galloping Goose train at the Railroad Museum in Flanders Park, which seats about 20 passengers and still does limited excursions in Durango CO, Chama NM and Ridgway CO. Back in the day it was used to run mail and passengers around the area.

DOLORES EVENTS

Dolores Farmers Market

June - October (Wednesdays 4pm - 7pm) in Flanders Park. Lots of artisans, farmers and crafters, with some dates featuring live music from local musicians.

Dolores RiverFest

(First Saturday in June) Live music all day on two stages, river parade, raft rides, vendors, food and beer garden at Joe Rowell Park. *doloresriverfest.org*

Dolores SummerFest

(Third Saturday in July) Live bands throughout the day, car show, drone competition, kids play area, vendors, food trucks and beer garden at Joe Rowell Park.

Boggy Draw Beat Down Bike Races

(First Saturday in August) 15-mile, 18-mile, 33-mile and 60-mile courses through the Boggy Draw Trail System. *doloresrace.com*

Escalante Days

(Second Saturday in August) The town's Founder's Day Celebration with a parade, duck race, chain saw and arm wrestling competitions, live music, kids games, vendors, food and beer garden at Flanders Park.

Dolores Harvest Fest

(First Saturday in October) Live music, hay rides, car show, kids play area, pumpkin painting, vendors, food and beer garden at Joe Rowell Park.

Check out visitdolores.com for other local events

MANCOS

#WESTLIVESHERE



Mancos has mastered the art of blending old traditions with a new, vibrant community. Historic buildings line downtown, filled with galleries, quaint shops and delicious dining. It's a place where modern-day travelers and locals navigate amongst stagecoaches, cattle drives and cowboys. No wonder Louis L'Amour gave Mancos Valley a special place in his heart and novels!

The Creative District features local artisans crafting beer, cider, pottery, jewelry, and other handmade treasures. Don't miss the Native American vintage gallery, or the world-renowned bronze sculpturist!

Mancos is home to farm-to-table restaurants, farmers markets, and hometown burger joints as well as one of the oldest continuously operating bars in Colorado. You'll also find plenty of lodging options: camping, RV, stunning bed and breakfasts, guest ranches and motels in close proximity to the heart of town. Horseback rides and wilderness trips are available with local wranglers.

Mancos is the perfect home base for hiking, biking and cross country skiing.

With main street parades, gallery tours and street fairs, the opportunities to become part of this friendly community present themselves at every turn. You may even see folks commuting around town on horseback!

This blend of old and new, in art and in life, makes Mancos a must-experience part of any visitor's stay. Stop by our kiosk on Grand and Main, or the Visitor Center on Bauer Avenue for more information or call 970.533.7434.

MANCOS EVENTS

MANCOS FARMERS MARKET June-October (Thursday's 4-7 PM) MANCOS BURROFEST

June 18th MANCOS DAYS

July 29-31

BREWFEST August TBD

ARTIST SUNDAY November 27th

OLD FASHIONED CHRISTMAS December 2nd











Lapidary & Silversmithing Supplies • Slabs Cabochons • Specimens • Carvings • Precious Stones Crystals • Custom Jewelry • Books • Beads & Supplies Gold Panning Supplies • Jewelry • Gift Items

www.sanjuangems.com 11523 Hwy. 145, Cortez (970) 565-9854

Explore the history of the Rio Grande Southern Railroad in Dolores, Colorado



Galloping Goose Historical Society Museum

Open Monday to Saturday 10 am - 5 pm Mid-May to Mid-October

Enjoy SPECIAL FULL-DAY EXCURSIONS

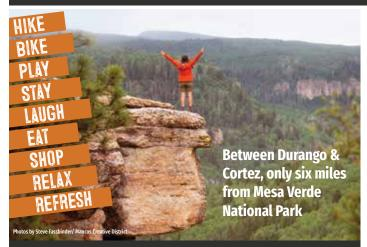
with RGS Galloping Goose No. 5 Railcar on the Durango and Silverton Narrow Gauge Railroad or the Cumbres & Toltec Scenic Railroad.

Contact the railroads for excursion information.

421 Railroad Ave. Dolores, CO • (970) 882-7082

GallopingGoose5.org

Discover Mancos: Where the West Still Lives



MANCOS & AT THE INTERSECTION OF ART & ADVENTURE

DISCOVER MANCOS! We are home to a myriad of cowboys, craftsmen, artists, musicians, brewers, chefs, farmers, makers, ranchers, adventurers, and more.

DON'T MISS OUR HISTORIC DOWNTOWN featuring random cattle drives, the Mancos Historic Opera House, Mancos Common Press, late 1800's buildings, galleries, restaurants, and lodging.



(970) 533-7434 for visitor information

Sponsored by Mancos Valley Chamber of Commerce www.mancosvalley.com Sponsored by Mancos Creative District www.mancoscreativedistrict.com

LODGING

MOTEL / HOTEL

ANETH LODGE - BUDGET 6

645 East Main Street • Cortez / 970.565.3453 anethlodge.com / ③ Aneth Lodge-Budget 6 Locally owned and operated motel. Clean and friendly, with competitive prices and prime Cortez location.

BAYMONT INN & SUITES 2279 Hawkins Street • Cortez / 970.565.3400 baymontinns.com / 🕜 baymont33417 Hometown hospitality and exceptional service at an affordable price. Offering Free Wi-Fi and complimentary breakfast.

BEST WESTERN TURQUOISE INN & SUITES 535 East Main Street • Cortez / 970.565.3778 bestwestern.com /) bestwesternturquoisecolorado Spacious rooms, cable satellite television with HBO®, coffee maker, mini fridge, and high-speed Internet.

COZY INN

440 South Broadway · Cortez / 970.565.3755 cortezcozyinn.com /) cortezcozyinn A true mom and pop hotel, owners James and Gloria Parks provide a warm welcome to their visitors.

DAYS INN OF CORTEZ 430 North State Street · Cortez / 970.565.8577 bit.ly/30ZGJ71 / manager@daysinncortez.com

DOLORES MOUNTAIN INN, LLC 701 Railroad Avenue • Dolores / 970.882.7203 doloresmountaininn doloresmountaininn@gmail.com

ECONO LODGE

2020 East Main Street · Cortez / 480.568.4625 choicehotels.com/co120

HOLIDAY INN EXPRESS MESA VERDE 2121 East Main Street • Cortez / 970.565.6000 coloradoholiday.com

MANCOS INN & HOSTEL 200 West Grand Avenue • Mancos / 970.533.9164 mancosinn.com

MESA VERDE - FAR VIEW LODGE Mile Marker 15 • Mesa Verde NP / 970.529.4422 visitmesaverde.com

MESA VERDE MOTEL

191 West Railroad Avenue • Mancos / 970.533.7741 mesaverdemotel.com

NATIONAL 9 INN - SAND CANYON 301 West Main Street • Cortez / 970.565.8562

OUTPOST MOTEL, CABINS & RV PARK 1800 Central Avenue • Dolores / 970.882.7271

doloresoutpostmotel.com

SUBURBAN EXTENDED STAY & QUALITY INN 1120 E Main St / 970-880-9700

RETRO INN AT MESA VERDE

2040 East Main Street · Cortez / 970.565.3738

SLEEPING UTE MOUNTAIN MOTEL

531 South Broadway · Cortez / 970.565.9352

SUPER 8 505 East Main Street • Cortez / 970.565.8888 bit lv/24kvcm4

DIL.IY/2AkvcmA TOMAHAWK LODGE

728 South Broadway · Cortez / 970.565.8521 tomahawkmotel.com

WHITE EAGLE INN

2110 South Broadway • Cortez / 970.565.3333 whiteeagleinn.com Sixteen clean, quiet, vintage motel rooms of various sizes. All ground level, park in front of your door.

CAMPGROUNDS & RV PARKS

ANCIENT CEDARS / MESA VERDE RV PARK 34979 Hwy 160 • Mancos / 970.565.3517 *ancientcedarsmesaverde.com* / () aancientcedars Unique RV park with pool, miniature golf, playground, dog park and rec room with pool table, pack-man and more.

CASA DEL CORAZÓN

3112 E 7th Ave · Durango (mailing only)

CIRCLE C RV PARK & CAMPGROUND, INC

28000 Road T · Dolores / 970.239.1850 circlecrv.com

COZY COMFORT RV PARK

1501 Central Avenue • Dolores / 970.882.2483 cozycomfortrvpark.com

DOLORES RIVER CAMPGROUND & CABINS 18680 Hwy 145 • Dolores / 970.882.7761

rjourney.com/locations/co/dolores/dolores-rivercampground-and-cabins DoloresRiverCampground /
DRC Beautiful, tree-filled, 35 acre campground on the

Dolores River on the San Juan Skyway.

43747 Road M • Mancos / 970.533.7000 echobasin.com

KELLY PLACE BED & BREAKFAST / RETREAT CENTER 14537 Road G • Cortez / 970.565.3125 kellyplace.com / 🕜 Kelly Place Bed & Breakfast This abode-style B&B and retreat center is set on a 38-acre plot with hiking trails to prehistoric ruin sites.

LA MESA RV PARK

2380 East Main Street • Cortez / 505.215.0712 lamesarvpark.com

MESA VERDE - MOREFIELD CAMPGROUND Mile Marker 4 • Mesa Verde NP / 970.565.2133 visitmesaverde.com

MESA VERDE RV RESORT 35303 Hwy 160 • Mancos / 970.533.7421

OUTBACK BY LLC

30325 Road L • Mancos / 970.560.4754 outback-rv.net

OUTPOST MOTEL, CABINS & RV PARK 1800 Central Avenue • Dolores / 970.882.7271 doloresoutpostmotel.com

PRIEST GULCH CAMPGROUND 27646 Hwy 145 • Dolores / 970.562.3810 priestaulch.com

SUNDANCE RV PARK 815 East Main Street · Cortez / 970.565.0997

sundancervpark.com

THE VIEWS RV PARK & CAMPGROUND 24990 Hwy 184 • Dolores / 970.749.6489 theviewsrvpark.com

GUEST RANCH

MAJESTIC DUDE RANCH 42688 Road N • Mancos / 970.533.7900 majesticduderanch.com

BED & BREAKFAST

GRIZZLY ROADHOUSE B&B AND VACATION RENTALS 3540 Hwy 160/491 • Cortez / 970.759.2345 grizzlyroadhouse.com

SOPHIA RETREAT AND EVENT CENTER 19581 Road 31 • Dolores / 970.882.4920 sophiaretreatcenter.com

VACATION HOME RENTALS

CANYON OF THE ANCIENTS GUEST RANCH

7950 Road G · Cortez / 970.565.4288

CASA CIELO RETREATS

15975 Road 30 · Cortez / 970.882.7503

CASA DEL CORAZON

923 Balsam Street · Cortez / 970.560.2767 airbnb.com/rooms/62343

CRITTER MOUNTAIN RANCH 30327 Road V.6 · Dolores / 970.882.4593 thenaturecenteratbutlercorner.com

HERITAGE HOUSE 538 East Montezuma Avenue • Cortez / 970.799.1811 vrbo.com/7151369ha

ROMANTIC GETAWAY 11245 Road 20 · Cortez / 970.799.2582 vacationrentalsdurango.com

STONE TURTLE LODGES 26965 Road N • Cortez / 970.403.5310 stoneturtlelodges.com

TEA ROSE COTTAGE 322 South Elm Street • Cortez / 970.799.1811 vrbo.com/7423232ha

THE BUNKER AT BATTLEROCK 12249 Road G · Cortez / 970.739.3158 airbnb.com/rooms/523472

THE CARLSON HOUSE 26408 Road N · Cortez / 970.739.3432 airbnb.com/rooms/22985411

CABIN

CORTEZ/MESA VERDE KOA

27432 East Hwy 160 · Cortez / 970.565.9301 cortezkoa.com

CIRCLE K RANCH 27758 Hwy 145 • Dolores / 970.562.3826 ckranch.com

LA PLATA MOUNTAINS CABINS Call for Directions • Mancos / 970.769.0694 Japlatamountainscabin.wordpress.com

THE BEAR CABIN 31683 Road W • Dolores / 808.561.6763 *vrbo.com/752437*

WILLOWTAIL SPRINGS

10451 Road 39 • Mancos / 970.533.7592

willowtailsprings.com / 👔 💿 willowtailsprings



SCAN HERE FOR LODGING INFORMATION



440 South Broadway | Cortez, CO 970.565.3755 ph 970.565.9088 fx www.cortezcozyinn.com









2279 Hawkins Street • Cortez | 970-565-3400 www.baymontinns.com

Our 100% smoke-free hotel is just minutes from Mesa Verde, the Four Corners, Hovenweep and other attractions

Enjoy the comfort and convenience of our AAA approved hotel: Continental Breakfast • Wi-fi • Business Center On-site Gym · Heated Indoor Pool & Hot Tub Sunrise/Sunset Deck

We love pets - call ahead to reserve a pet friendly room



CORTEZ
ANGEL'S END ZONE
309 North Broadway / 970.565.4022
ARBY'S
504 South Broadway / 970.565.1856 / arbys.com
BENY'S DINER
200 West Main Street / 970.565.5337 benysdiner.com
BLONDIE'S TROPHY ROOM
45 East Main Street / 970.565.4015 restaurant.com
BUBBA'S RESTAURANT
18806 Hwy 491 / 970.882.3337
BURGER BOY DRIVE IN 400 East Main Street / 970.565.7921
BURGER KING
520 West Main Street / 970.564.0725 / burgerking.com
COLD STONE CREAMERY & ROCKY MTN. CHOCOLATE 215 South Sligo #5 / 970.565.2725 coldstonecreamery.com
CORTEZ DAIRY QUEEN 1127 East Main Street / 970.565.9266
DENNY'S
2059 East Main Street / 970.564.0832 / dennys.com
DESTINATION GRILL 2121 East Main Street / 970.516.1111 destinationgrill.com
DOMINO'S 2224 East Main Street / 970.565.7373 / dominos.com
EL GRANDE CAFÉ 28 East Main Street / 970.565.9996
FB ORGANICS 1 West Main Street / 970.516.1200 flatbellycortez.com
FIESTA MEXICANA 430 North State Hwy 145 / 970.565.426 lafiestamexicana.com
GUSTAVO'S 125 East Main Street / 970.565.4633 clover.com
HONG KONG CHINESE RESTAURANT
332 West Main Street / 970.564.8423
HUNAN CHINESE RESTAURANT
2561 East Main Street / 970.565.0919
J. FARGO'S FAMILY DINING & MICRO BREWERY 1209 East Main Street / 970.564.0242 jfargos.com
KFC
2222 East Main Street · Cortez / 970.565.6228 kfc.com
LA CASITA DE CORTEZ
332 East Main Street / 970.565.0223 lacasitadecortez.com
LOTSA PASTA - THAT'ZA PIZZA
439 East Main Street / 970.565.8500 Iotsapastaandthatzapizza.com
LOUNGIN' LIZARD
2 West Main Street • Cortez / 970.516.1998 lounginlizardcortez.com
MAIN STREET BREWERY & RESTAURANT
21 East Main Street / 970.564.9112 mainstreetbrewerycortez.com
MCDONALD'S
1322 East Main Street / 970.565.6004 mcdonalds.com

CORTEZ

MI MEXICO RESTAURANT 550 South Broadway / 970.564.3702
OCEAN PEARL RESTAURANT
300 East Main Street / 970.565.3888 oceanpearlco.com
ONCE UPON A SANDWICH AND THE BAR
7 West Main Street / 970.565.8292
PAPA MURPHY'S TAKE-AND-BAKE PIZZA
1423 East Main Street, Ste. B / 970.565.7272 papamurphys.com
PIPPO'S CAFÉ
100 West Main Street / 970.565.6039 pipposcafe98.wixsite.com/mysite
PIZZA HUT
1119 East Main Street / 970.565.4037 pizzahut.com
SHILOH STEAKHOUSE
5 South Veach Street / 970.565.6560
SILVER BEAN COFFEE
410 West Main Street / 970.946.4404
SONIC DRIVE IN
436 South Broadway / 970.565.3102 sonicdrivein.com
STONEFISH SUSHI AND MORE
16 West Main Street / 970.565.9244 stonefishsushi.com
SUBWAY
1219 East Main Street / 970.565.2412 subway.com
SUBWAY - WALMART
1835 East Main Street / 970.564.8060 subway.com
TACO BELL
1300 East Main Street / 970.565.7494 tacobell.com
TEQUILA'S MEXICAN RESTAURANT 1740 East Main Street #1 / 970.565.6868
THAI CORTEZ
1430 East Main Street / 970.564.3151
THE FARM BISTRO & LOUNGE
34 West Main Street / 970.565.3834 thefarmbistrocortez.com
THE PIE MAKER BAKERY
17 North Harrison Street / 970.560.6039 piemakerbakery.com
THE WIGGLIN' PIG
44 West Main Street / 970.516.1744 thewigglinpig.com
UTE COFFEE SHOP
17 South Broadway / 970.565.2650
WENDY'S
221 East Main Street / 970.564.9241 wendys.com
WILDEDGE BREWING COLLECTIVE
111 North Market Street / 970.565.9445 wildedgebrewing.com
YELLOW CAR COUNTRY WINES
1345 South Broadway / 970.560.5753
yellowcarcountrywines.com
Enjoy wine tastings and snack plates to share.

DOLORES

DOLORES FOOD MARKET
400 Railroad Avenue / 970.882.7353 doloresfoodmarket.com
DOLORES RIVER BREWERY
100 South 4th Street / 970.882.4677 doloresriverbrewery.com
LOOP'S COFFEEHOUSE & BISTRO
795 Railroad Avenue / 970.676.0544
MONTEZUMA MEXICAN RESTAURANT
18396 Highway 14 / 970.676.0043
PONDEROSA RESTAURANT Hwy 145 & 8th Street / 970.882.7910
THE DEPOT
520 Railroad Avenue / 970.882.7500
MANCOS
ABSOLUTE BAKERY AND CAFÉ
110 South Main Street / 970.533.1200
CATTLE DRIVE COFFEE
38651 Hwy 160 / 360.661.4563 cattledrivecoffee.com
CHAVOLO'S MEXICAN RESTAURANT
121 Railroad Avenue / 970.533.9935
FAHRENHEIT COFFEE ROASTERS ESPRESSO BAR 201 Grand Avenue / 970.533.7624
HAMBURGER HAVEN
108 East Grand Avenue / 970.533.7919
MANCOS BREWING COMPANY
484 East Frontage Road / 970.533.9761 mancosbrewingcompany.com
OLIO 114 West Grand Avenue / 970.533.1381 oliomancos.com
THE MANCOS PIZZA COMPANY
280 East Frontage Road #5 / 970.533.1390
ZUMA NATURAL FOODS 299 North Main Street / 970.533.7300
MESA VERDE
MESA VERDE - FAR VIEW LOUNGE
Mile Marker 15 • Mesa Verde National Park 970.529.4422 / visitmesaverde.com
MESA VERDE - FAR VIEW TERRACE
Mile Marker 15 • Mesa Verde National Park
970.529.4416 / visitmesaverde.com
970.529.4416 / visitmesaverde.com MESA VERDE - METATE ROOM
MESA VERDE - METATE ROOM Mile Marker 15 • Mesa Verde National Park
MESA VERDE - METATE ROOM Mile Marker 15 • Mesa Verde National Park 970.529.4422 / visitmesaverde.com



SCAN HERE FOR DINING INFORMATION



Best **Western**_®

Turquoise Inn & Suites

535 East Main · Corez, CO Phone: 970-565-3778 · Fax: 970-565-3439

Reservations: 800-547-3376

Email: 06009@hotel.bestwestern.com

- **10** minutes from Mesa Verde National Park •
- **Deluxe King Suites with Jet Tub or Fireplace** •
- **Beautifully Remodeled & Spacious Suites** •
- **In-room High Speed Internet Access** •
- **Deluxe Continental Breakfast** Ö
- Seasonal Heated Outdoor Pool/Indoor Jet Pool
- **Business Center in Lobby** •
- Guest Laundry | Airport Shuttle | Pets Allowed









TIME. PLACE.

EXPERIENCE ANCIENT LANDS AND DARK SKIES IN MESA VERDE COUNTRY.



CORTEZ . DOLORES . MANCOS



COLORADO